


Woodford Neighbourhood Forum



Autumn leaves at the Deanwater Hotel



Welcome

- Introductory remarks and housekeeping
- Apologies
- Agenda
 - AGM
 - Neighbourhood Plan Monitoring Report
 - Local Update
 - Questions and Discussion



Field by Wilmslow Road

Chairman's Report





Lancaster over Woodford





Misty morning behind Chester Road by Jude Craig

Approval of Treasurer's Report



Reflections on Moor Lane by Robin Berriman



WOODFORD NEIGHBOURHOOD FORUM FINANCIAL REPORT FOR THE YEAR TO 30 JUNE 2022

	2022		2021	
	£	£	£	£
Bank				
Balance 1 July 2021		896		914
Website host renewal	18		18	
Website domain renewal (3 years)	25		0	
Leaving gifts for two committee members	34		0	
Meeting room hire	5		0	
Woodford showcase leaflets and posters	123		0	
		205		18
Balance 30 June 2022	3	691	5. 10-	896

R B Berriman FCA 25 August 2022

Election of Management Committee





Geese in field by Church Lane

Nominations for Committee 2022/23

Chair

Hon Sec


Treasurer

- 1. Terry Barnes
- 2. Evelyn Frearson
- 3. Robin Berriman
- 4. Jane Sandover
- 5. Jude Craig
- 6. Janet De Vecchis
- 7. Zoe Jones
- 8. Maxine Wood
- 9. John Knight
- 10. Paul Goodman
- Paul Rodman Chris Coppock

Co-opted former resident Co-opted Expert Co-opted Expert

Corresponding Corresponding

Many thanks as always to our two planning advisors, Paul Goodman and John Knight, without whom our task would be very much more difficult.











Autumn leaves at the Deanwater Hotel

Update Meeting





Satellite image of Woodford January 2022

Update Agenda



- Monitoring Report
- Other Local Neighbourhood Plans
- Stockport Local Plan
- Cheshire East Council Plans
- Handforth Garden Village
- Poynton Relief Road progress
- Changes to Planning Regulations
- Places for Everyone (formerly GMSF)
- Save Greater Manchester's Green Belt Association
- Woodford Garden Village



Shire horses near Davenport Arms



Monitoring Report

- Review effectiveness and relevance of WNP
 - Planning applications
 - Awareness of WNP
 - Use of WNP by Stockport Council.
 - Contentious applications
- Village Aspirations
- Stockport Local Plan update
- Future Tasks
- Appendices with details



View of Lyme Park from Barr Green Cottage



Key to table

WNF objected
WNF made comments
Called in to Area Committee
WNP not referenced in SMBC report
Refused by SMBC



Example extracts from table

Ref Number	Application	WNF comments	Called in to Area Committee	Status (at end Sep 22)	WNP policies cited by SMBC
DC/083453	Windyridge 52 Hall Moss Lane, woodland to garden	Objections. Requested TPO.		Refused. Not compliant with NPPF, UDP or WNP	ENV3
DC/083335	14 Jenny Lane, extensions	No objections. Comments	Recommended approval	Permitted	DEV3, DEV4
DC/083684	2 Jenny Lane, change of use	No comments.		Permitted	DEV3, DEV4
DC/083677	Moorend Farm infill, minor modifications	No comments.	Recommended approval	Permitted	DEV1, DEV4
DC/083827	374 Chester Road, roof mods and balcony	No comments.		Permitted	None
DC/083974	195 Moor Lane, extension rebuild	No objections. Supportive comments.		Permitted	DEV3, DEV4
DC/084051	1 Moor Lane, retention of flagpole	No comments.			



Example extracts from table

Ref Number	Application	WNF comments	Called in to Area Committee	Status (at end Sep 22)	WNP policies cited by SMBC
DC/084162	219 Woodford Road extension	Commented on size and WNP not referenced.	Recommended approval	Permitted	DEV3, DEV4 ENV3, ENV4
DC/084187	63 Bridle Road, orangery	No comments.		Refused. No very special circumstances	DEV3, DEV4
DC/084225	175 Moor Lane, extension	No comments.		Permitted	DEV3, DEV4
DC/084222	Orchards Church Lane, discharge of conditions	No comments.		Decided	
DC/084261	386 Chester Road, extension	No comments except noted WNP not referenced.	Recommended approval	Permitted	DEV3, DEV4
DC/083867	Woodford Cricket Club, micro-brewery.	Comments.	Recommended approval		
DC/084225	Rose Cottage Bridle Road, extension	No objections.		Permitted	DEV3, DEV4



Example extracts from table

Ref Number	Application	WNF comments	Called in to	Status	WNP
			Area	(at end Sep 22)	policies
			Committee		cited by
					SMBC

DC/084618	Bridle Road, two new houses	Objections.	Called in <i>Under review</i>		
DC/084754	61 Bridle Road	No comments.			
DC/084450	35 Jenny Lane, extension	No comments.		Permitted	DEV3, DEV4
DC/084994	14 Jenny Lane, wall	Objections.		Permitted	None
DC/085044	368 Chester Road, extension	Objections		Permitted	DEV3 DEV4
DC/085065	Chester Road, 5G mast on grass verge by Notcutts	WNF not notified. Objections.		Refused. Fails design standards in DPD and WNP. Appeal lodged	DEV3
DC/085265	32 Church Lane, extension	No comments		Permitted	None
DC/085887	Redrow commercial centre	Objections			



Key observations

- Large number of planning applications in the Woodford Neighbourhood Area again (51)
- Many applications for extensions, which were mostly non-contentious
- Some applications for very large extensions representing large volume increases
- Problems with receipt of notifications by WNF from SMBC and unreliable access to the SMBC planning website
- Planning officers have offered to meet WNF management committee to discuss
- A few controversial applications



Controversial applications

Prior approval by a telecoms company for a 5G mast



Image created by resident with 5G mast image superimposed on proposed site



Controversial applications

 Disappointing design for the proposed commercial centre on the Woodford Garden Village

Proposed Building 5.5 Key Views

19





Artist's impression in Design and Access Statement

Infill development on Bridle Road













Implementation of Aspirations

Encouraging walking, cycling and community integration

- Woodford Showcase at Community Centre 18 June 2022 increased awareness of local businesses and organisations
- Redrow provided funds for the marquee
- Woodford Summer Fair 10 June 2023



Future tasks

Continue to respond to planning applications

22

- Continue to monitor implementation
- Monitor changes in local and national policies
- Continue to advocate for the aspirations
- Review of WNP will be needed:
 - when new Stockport Plan is adopted
 - or after five years in 2024

You can view the Monitoring Report here

http://woodfordnf.co.uk/wpcontent/uploads/2022/10/Woodford-Neighbourhood-Plan-Monitoring-Report-15-October-2022.pdf



Rainbow over Church Lane



Local Neighbourhood Plans

Stockport

- Woodford: adopted 2019
- High Lane: adopted 2021
- Marple: in progress
- Mellor, Marple Bridge, Mill Brow and Compstall: in progress
- Cheshire East
 - Handforth: adopted 2018
 - Bolington: adopted 2018
 - Poynton: adopted 2019
 - Wilmslow: adopted 2019
 - Alderley Edge: adopted 2021
 - And many more

- Greater Manchester
- Altrincham, Trafford: 2017
- Warburton, Trafford: in progress
- Flixton, Trafford: in progress
- Rooley Moor, Rochdale: in progress
- Thornham St John, Rochdale: in progress
- Denton South, Tameside: in progress
- Mossley, Tameside: in progress
- Saddleworth, Oldham: in progress
- Chadderton, Oldham: in progress
- Leigh, Wigan: in progress
- Abram, Wigan: in progress
- Horwich, Bolton: in progress
- Over Hulton, Bolton: in progress
- And others



Find out more



About the Stockport Local Plan

The Local Plan will be used to assess planning applications for new developments up until 2038.



Steps in the plan

Find information about the different steps that are required to develop our plan.



Our key principles

Find information about the key principles that our plan will follow.

https://www.stockport.gov.uk/showcase/stockport-local-plan





Text from the Stockport Council website

What is the Local Plan

"Our Local Plan will set out the vision for future development in the borough. It will be used to help decide on planning applications and other planning related decisions for the next 15 years. The plan is a guide to what can be built where, known as a land use plan."

https://www.stockport.gov.uk/about-the-stockport-local-plan/what-is-the-local-plan



Text from the Stockport Council website

Why we have the Local Plan

"Adopting the Local Plan will:

- make sure Stockport has the right land, homes and infrastructure in the right places, for current and future generations
- address the key issues facing the borough such as the climate emergency
- identify those places and sites where change and development can best be accommodated
- help us plan for development in a coordinated way whilst protecting what we value most in Stockport such as our environment, community and heritage assets"

https://www.stockport.gov.uk/about-the-stockport-local-plan/why-we-have-the-local-plan



- Stockport Borough Plan established key principles for a Local Plan
- Involved consultation with a wide range of local organisations during 2020.

https://www.onestockport.co.uk/the-stockport-borough-plan/

- Stockport Council is currently preparing an updated Local Plan
- Consultation in autumn 2022 was postponed due to current uncertainties at national level and economic pressures on residents and businesses
- Stockport Council meeting on 6th October agreed that consultation should commence by no later than 28th January 2023

https://democracy.stockport.gov.uk/ieListDocuments.aspx?Cld=140&Mld=28352

CEC Local Plans

- CEC local Plan Part 1 adopted 2017.
- Part 2 Site Allocations and Development Policies Document (SADPD)
- Examination completed
- Inspector has published report

 Cheshire East Local Plan

 Revised

 Publication Draft

 Site Allocations

 and Development

 Dolicies Document

 ('Clean' version)

 September 2020

Cheshire East

https://www.cheshireeast.gov.uk/council_and_democracy/council_information/media_hub/media_releases/council's-proposals-to-revise-and-strengthen-planning-policy-is-backed-by-planning-inspector.aspx




- Site allocation in CEC Local Plan Part 1, adopted 2017
- On Government list of "flagship" Garden Villages
- Hybrid Planning Application submitted to CEC May 2019.
- Two parts to PA:
 - Outline planning application for demolition works, 1500 new homes, employment uses, village centre, infrastructure, new green infrastructure.
 - Full planning application for initial preparation and infrastructure works.
- New documents posted on website in Sep 2022
- The applicant is the Borough Council as it owns some of the land.
- The Council's Economic Development Team are leading the project not the Planning team.



Planning application for initial preparation and infrastructure works including:

- earthworks, remediation, re-profiling and preparation; access works
- other highway infrastructure; drainage; utilities; demolition and replacement of A34 bridge
- strategic green infrastructure; and other associated infrastructure.

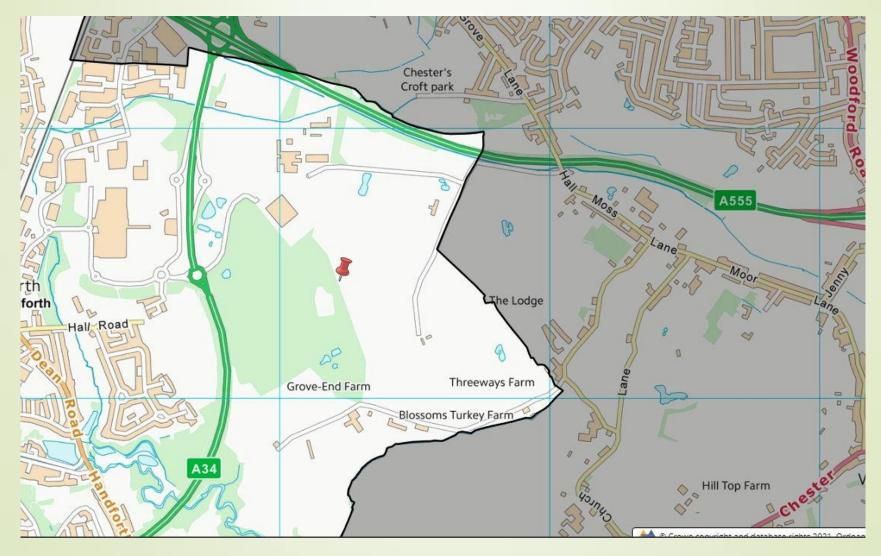






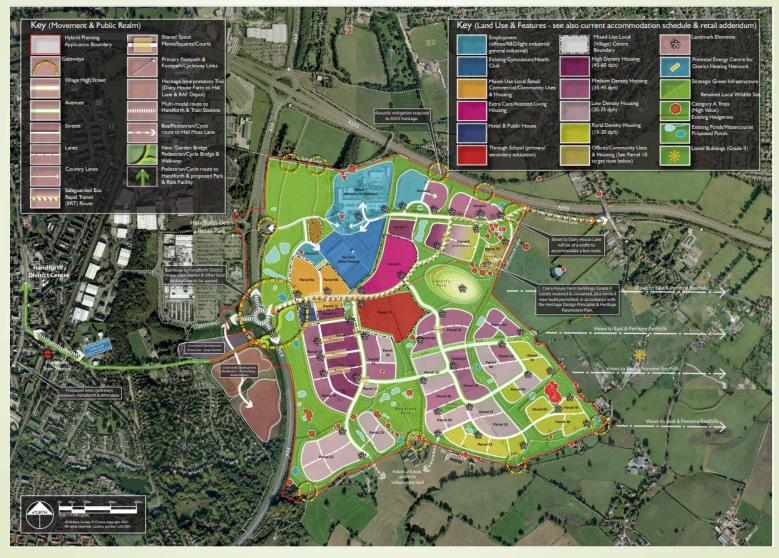


Map in Planning Application





Masterplan in Design and Access Statement Sep 2022



Changes to Planning Regulations



- Levelling up and Regeneration Bill going through Parliament
- Revised NPPF (expected next year)
- Consultation on economic burden of net zero target (ends 27 Oct)

https://www.gov.uk/government/consultations/review-of-net-zero-call-forevidence

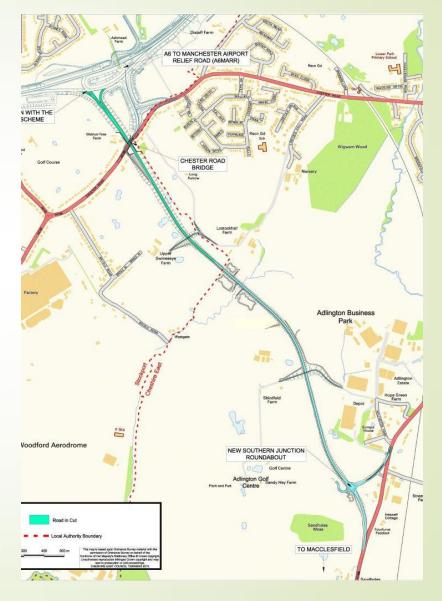
- The BEIS Secretary of State commissioned a review to ensure that delivering the net zero target does not place undue burdens on businesses or consumers.
- Report at the end of 2022.
- Consulting investors, industry, and experts in different fields
- Supplementing with a broad call for evidence, giving the general public, businesses and other organisations a chance to share their views on the whole economy transition, maximising net zero growth opportunities, the challenges to address in this review and the future of net zero."



Poynton Relief Road

- Joint project between Stockport and Cheshire East Councils
- Graham awarded the £26.5m contract, including some Government funding in September 2019
- 3.5km long, two-way single carriageway road.
- Upgrade two off-site junctions at Adlington Crossroads and Bonis Hall Lane, along A523
- Footway and cycleway facilities, two new overbridges, and ponds for drainage

https://www.graham.co.uk/poynton-reliefroad





Poynton Relief Road

- Traffic disruption at Chester Road, Bonis Hall Lane, Adlington crossroads
- Graham issue messages about progress and traffic disruption
- Completion expected early in 2023
- Landscaping maintenance continuing up to 2027





Images from Graham website

Woodford Garden Village



Photo by Simon James



Woodford Garden Village

- Aviator pub opened 25 Feb 2021
- Woodford School opened for first pupils 7 Sep 2022
- Opening ceremony 4 Oct 2022





Places for Everyone (GMSF)

- Stockport withdrew from GMSF (Dec 2020).
- Remaining 9 boroughs prepared PfE
- Submitted to Secretary of State

39

- Examination by panel of 3 inspectors underway
- Hearings start 1st Nov 2022
- Expected to run through to April 2023
- Modifications to be expected

Adoption
 PFE plan and supporting documents:
 https://www.greatermanchester-ca.gov.uk/what-we-do/planning-and-housing/places-for-everyone/the-plan/

Examination website https://www.hwa.uk.com/projects/gmca/

August 2021 Places For Everyone Joint Development Plan Document – Bolton, Bury, Manchester, Oldham, Rochdale, Salford, Tameside, Trafford, Wigan



GREATER MANCHESTER DOING THINGS DIFFERENTLY



Save Greater Manchester's Green Belt Group

- Comprises 50 Save Green Belt groups in Greater Manchester.
- Currently focussed on responses to the PfE Examination
- Aim to avoid loss of Green Belt

- Statements have been submitted to Inspectors
- SGMGB central organisation and several members groups will attend the hearings
- Jackie Copley, qualified planner working for CPRE, representing SGMGB in some hearing sessions





Discussion and Questions



Livery for zebra's at Dean Valley Stables?